## The Marine Invasive Non-Native Species *Didemnum vexillum*: Survey of intertidal and shallow sub-tidal artificial infrastructure in Loch Creran Scottish Marine and Freshwater Science Report Vol 9 No 11

L Brown, M Gubbins, D Donnan, and J Dodd

Published by Marine Scotland Science

ISSN: 2043-7722

DOI: 10.7489/12127-1

Marine Scotland Science is the directorate of the Scottish Government responsible for the integrated management of Scotland's seas. Marine Scotland Science (formerly Fisheries Research Services) provides expert scientific and technical advice on marine and fisheries issues. Scottish Marine and Freshwater Science is a series of reports that publish results of research and monitoring carried out by Marine Scotland Science. It also publishes the results of marine and freshwater scientific work that has been carried out for Marine Scotland under external commission. These reports are no subject to formal external peer review.

This report presents the results of marine and freshwater scientific work carried out by Marine Scotland Science.

## © Crown copyright 2018

You may re-use this information (excluding logos and images) free of charge in any format or medium, under the terms of the Open Government Licence. To view this licence, visit: <a href="http://www.nationalarchives.gov.uk/doc/open-governmentlicence/version/3/">http://www.nationalarchives.gov.uk/doc/open-governmentlicence/version/3/</a> or email: <a href="mailto:psi@nationalarchives.gsi.gov.uk">psi@nationalarchives.gsi.gov.uk</a>

Where we have identified any third party copyright information you will need to obtain permission from the copyright holders concerned.

## The Marine Invasive Non-Native Species *Didemnum vexillum*: Survey of intertidal and shallow sub-tidal artificial infrastructure in Loch Creran

L Brown<sup>1</sup>, M Gubbins<sup>1</sup>, D Donnan<sup>2</sup>, and J Dodd<sup>2</sup>

<sup>1</sup>Marine Scotland Science, Marine Laboratory 375 Victoria Road, Aberdeen, AB11 9DB

<sup>2</sup>Scottish Natural Heritage

## **Background**

A Rigid Inflatable Boat (RIB) survey of Loch Creran took place on Tuesday 1<sup>st</sup> and Wednesday 2<sup>nd</sup> of November 2016, to look for the presence of *Didemnum vexillum* (Dvex) on structures within the loch. A range of floating, natural and artificial hard structures were looked at during the survey. Three MSS staff (Matt Gubbins, Paul Macdonald and Lyndsay Brown) and two SNH staff (David Donnan and Jane Dodd) were involved. Types of structures that were surveyed are listed in Table 1 and Table 2 provides details for each structure. Areas of the loch surveyed with location of structures are detailed in Figure 1.

**Table 1**Type and number of structures surveyed within the loch.

Structure type	No. of structures surveyed
Individual moorings (M)	29
Vessels plus their moorings (VM)	11
Disused mussel farm moorings (MFM)	5
Rafts (R)	2
Piers (PR)	2
Pontoons (PN)	3
Bridge (B)	1
Natural mussel bed (NMB)	1

A combination of visual inspection and live camera feed via a pole-cam was used in the survey. At each structure the pole-cam was lowered into the water and gently manoeuvred around the structure while the live feed was monitored on a screen (Figure 1). Live feed was recorded on a GoPro that was also attached to the pole so that footage could be played back for closer, clearer inspection of fouling (Figure 2).

No Dvex-looking material was observed on any surveyed structure. General fouling communities consisting of algae, mussels, barnacles, amphipods, bryozoans and solitary and colonial sea squirts were found on moorings, pontoons, piers, rafts and the bridge (Figures 3 – 20). Vessel hulls were in good order, some with the beginnings of an algal biofilm and barnacles. Screen shots from GoPro footage show typical fouling on each of the surveyed structure types (Figures 21 – 29). No colonial sea squirt observed resembled Dvex, however two unidentified samples were collected for molecular identification to confirm that they are not Dvex (M29 (LcDv42) and R1 (LcDv41), Table 2 and Figure 16). Sequencing of the partial COI gene indicated that the unidentified organisms was not Dvex but a *Rophalaea*-like tunicate.

Water sampling for further investigative work into the feasibility of eDNA took place off the Caledonian Oysters site and South Shian Fisheries site. Three replicates at three different locations at each site were collected (Table 3).

**Table 2**Details of structures surveyed and Dvex observations.

Survey	Structure	Date	Time	Lat/long	Dvex
ID					observation
M1	Mooring	1/11/16	12.03	56 33.188N,	-ve
				005 15.828W	
M2	Mooring	1/11/16	12.06	56 33.218N,	-ve
				005 15.879W	
VM1	Vessel 'Spindrift'	1/11/16	13.14	56 33.215N,	-ve
	and mooring			005 15.904	
M3	Mooring	1/11/16	12.22	56 32.891,	-ve
				005 17.037W	
NMB	Mussel bed	1/11/16	12.29	56 32.936,	-ve
				005 16.885W	
B1	Bridge pier	1/11/16	12.39	56 32.838N,	-ve
				005 17.428	
M4	Creagan Inn 1	1/11/16	12.54	56 32.951N,	-ve
				005 18.057W	
M5	Creagan Inn 2	1/11/16	12.59	56 32.968,	-ve
				005 18.067W	
M6	Creagan Inn 3	1/11/16	13.01	56 32.993N,	-ve
				005 18.068W	
M7	Mussel farm	1/11/16	13.36	56 32.517N,	-ve
	(single buoy)			005 19.434W	
M8a	Mussel farm	1/11/16	13.48	56 32.492N,	-ve
	(group of buoys)			005 19.494W	
M8b	Single buoy	1/11/16	13.59	56 32.488N,	-ve
	beside group			005 19.500W	
M9	Second group of	1/11/16	14.17	56 32.355N,	-ve
	buoys			005 19.668W	

M10	Third group of buoys	1/11/16	14.45	56 32.224N, 005 19.814W	-ve
PR1	Old pier at Creran moorings	1/11/16	13.04	56 31.680N, 005 19.288W	-ve
PR2	Barcaldine MRC pier	1/11/16	15.11	56 31.715N, 005 19.095W	-ve
PN1	Scottish Sea Farms pontoon at MRC	1/11/16	15.28	56 31.719N, 005 19.036W	-ve
M11	Yellow mooring off MRC	1/11/16	15.40	56 31.742N, 005 19.200W	-ve
M12	Creran moorings	1/11/16	15.42	56 31.737N, 005 19.237W	-ve
M13	Creran moorings	1/11/16	15.45	56 31.733N, 005 19.272W	-ve
M14	Creran moorings	1/11/16	15.46	56 31.735N, 005 19.332W	-ve
M15	Creran moorings	1/11/16	15.48	56 31.740N, 005 19.375W	-ve
M16	Creran moorings	1/11/16	15.50	56 31.732N, 005 19.408W	-ve
M17	Creran moorings	1/11/16	15.52	56 31.746N, 005 19.441W	-ve
M18	Creran moorings	1/11/16	15.55	56 31.768N, 005 19.495	-ve
M19	Grey mooring east of MRC	2/11/16	11.12	56 32.027N, 005 18.695W	-ve
VM2	Vessel 'SSF' and mooring	2/11/16	11.18	56 32.000N, 005 18.746W	-ve
M20	Grey mooring	2/11/16	11.27	56 32.029N, 005 18.788W	-ve
VM3	Vessel 'Felsted' and mooring	2/11/16	11.31	56 32.051N, 005 18.838W	-ve
M21	Grey buoy	2/11/16	11.49	56 32.302N, 005 18.601W	-ve
M22	Creel buoy	2/11/16	11.55	56 32.221N, 005 18.703W	-ve
M23	Yellow buoy	2/11/16	11.57	56 32.137N, 005 18.896W	-ve
M24	Green navigation buoy	2/11/16	12.03	56 31.876N, 005 19.162W	-ve
VM4	Vessel 'Legend of Brough' and mooring	2/11/16	12.09	56 31.877N, 005 19.018W	-ve
VM5	Vessel 'Staffa Tours' and mooring	2/11/16	12.13	56 31.721N, 005 19.171W	-ve
VM6	Vessel 'Serpula' and moorings	2/11/16	12.19	56 31.678N, 005 19.354W	-ve
M25	Navigation mark on west side Creran moorings	2/11/16	12.27	56 31.687N, 005 19.600W	-ve

M26	Moorings at South Shian	2/11/16	14.04	56 31.594N, 005 24.283W	-ve
M27	Mooring	2/11/16	14.10	56 31.580N, 005 24.323W	-ve
M28	Mooring	2/11/16	14.15	56 31.607N, 005 24.330W	-ve
M29	Small mooring	2/11/16	14.20	56 31.634N, 005 24.330W	-ve but UI suspect sample collected was Rophalaea- like
M30	Small mooring	2/11/16	14.32	56 31.664N, 005 24.289W	-ve
M31	mooring	2/11/16	14.40	56 31.701N, 005 24.246W	-ve
R1	Ex mussel raft – now tern colony	2/11/16	14.47	56 31.762N, 005 23.996W	-ve but UI suspect sample collected was Rophalaea- like
M32	Red mooring	2/11/16	15.10	56 31.174N, 005 23.802W	-ve
M33	Mooring	2/11/16	15.13	56 31.111N, 005 23.915W	-ve
M34	Mooring	2/11/16	15.15	56 31.076N, 005 23.924W	-ve
VM7	Vessel 'Tilleadh' and mooring	2/11/16	15.18	56 31.031N, 005 23.900W	-ve
VM8	Vessel moored off Caledonian Oysters site	2/11/16	15.29	56 30.798N, 005 22.513W	-ve
R2	Raft at sealife centre	2/11/16	15.40	56 31.170N, 005 20.538W	-ve
VM9	Vessel 'Audrey' and mooring	2/11/16	15.44	56 31.168N, 005 20.627W	-ve
VM10	Vessel 'Louise' and mooring	2/11/16	15.47	56 31.167N, 005 20.586W	-ve
VM11	Vessel 'Three Girls' and mooring	2/11/16	15.50	56 31.168N, 005 20.556W	-ve
PN2	Sealife centre pontoon	2/11/16	15.53	56 31.141, 005 20.598W	-ve
PN3	MRC pontoon	2/11/16	16.05	56 31.776N, 005 18.924W	-ve

**Table 3**Water sampling details.

Survey ID	Area	Date	Time	Lat/long	Depth (m)
HV farm 1	Off	2/11/16	12.46	56 30.838N,	Not recorded
	Caledonian			005	
	Oysters farm			23.088W	
HV farm 2	Off	2/11/16	12.51	56 30.877N,	2.5
	Caledonian			005	
	Oysters farm			23.137W	
HV farm 3	Off	2/11/16	12.59	56 30.996N,	2.2
	Caledonian			005	
	Oysters farm			23.295W	
RT farm 1	Off South	2/11/16	13.16	56 31.603N,	6.8
	Shian			005	
	Fisheries			24.069W	
	farm				
RT farm 2	Off South	2/11/16	13.25	56 31.573N,	7.0
	Shian			005	
	Fisheries			24.308W	
	farm				
RT farm 3	Off South	2/11/16	13.34	56 31.594N,	5.5
	Shian			005	
	Fisheries			24.378W	
	farm				

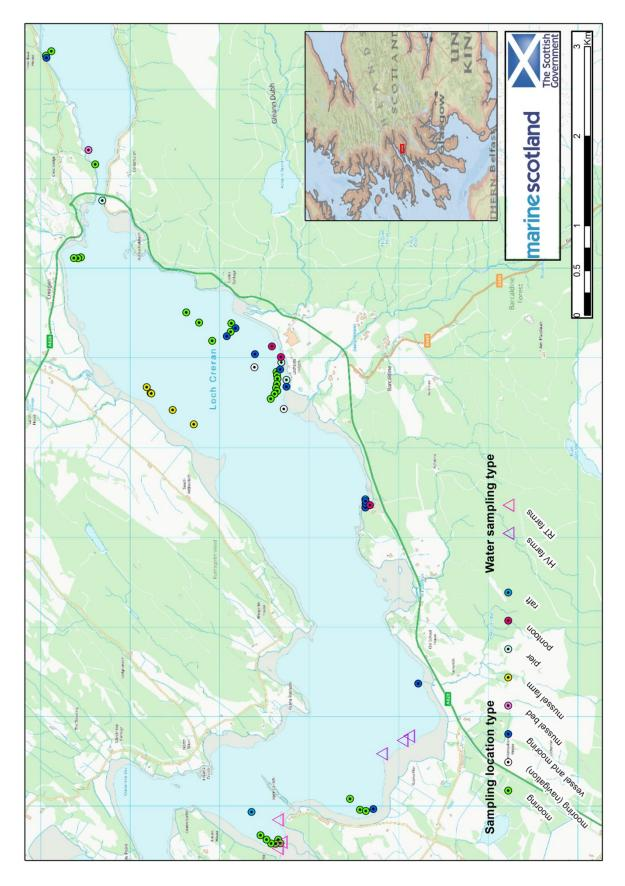


Figure 1: Areas of the loch surveyed showing locations of structures.



Figure 2: Pole-cam surveying a mooring.



Figure 3: Pole-cam with GoPro attached.




Figure 4: Typical fouling of algae and mussels on mooring



Figure 5: Fouling of mussels and barnacles on central stanchion of bridge.



**Figure 6:** Light fouling of barnacles and mussels on mooring, with mussels visible on the mooring chain.



Figure 7: Heavy fouling of mussels on mooring rope.




Figure 8: Some fouling of barnacles on disused mussel farm moorings.



Figure 9: Heavy general fouling assemblage on disused mussel farm netting.



Figure 10: Sections of old pier at Creran Moorings.



**Figure 11:** Fouling of pier at Barcaldine, Marine Resource Centre with algae, mussels and barnacles.



Figure 12: Scottish Sea Farms pontoon at the Marine Resource Centre.



Figure 13: Light algal biofilm on mooring.



Figure 14: Hydroids and some algae present on a mooring.



Figure 15: Fouling of algae and mussels on mooring ropes.



Figure 16: Unidentified colonial tunicate (Rophalaea-like) on mooring M29.



Figure 17: Unused mussel raft currently used as tern colony.



Figure 18: Raft at Sealife Centre.



Figure 19: Pontoon at Sealife Centre.



Figure 20: Pontoon at Marine Resource Centre.



Figure 21: Video footage still of vessel hull.



Figure 22: Video footage still of vessel mooring chain.




Figure 23: Video footage still of vessel mooring underside.



Figure 24: Video footage still of disused mussel farm mooring and ropes.




Figure 25: Video footage still of raft.



Figure 26: Video footage still of pier stanchion.



Figure 27: Video footage still of pontoon underside.



Figure 28: Video footage still of bridge stanchion.



Figure 29: Video footage still of natural mussel bed.

© Crown copyright 2018

Marine Scotland Science Marine Laboratory 375 Victoria Road Aberdeen AB11 9DB

Copies of this report are available from the Marine Scotland website at <a href="https://www.gov.scot/marinescotland">www.gov.scot/marinescotland</a>